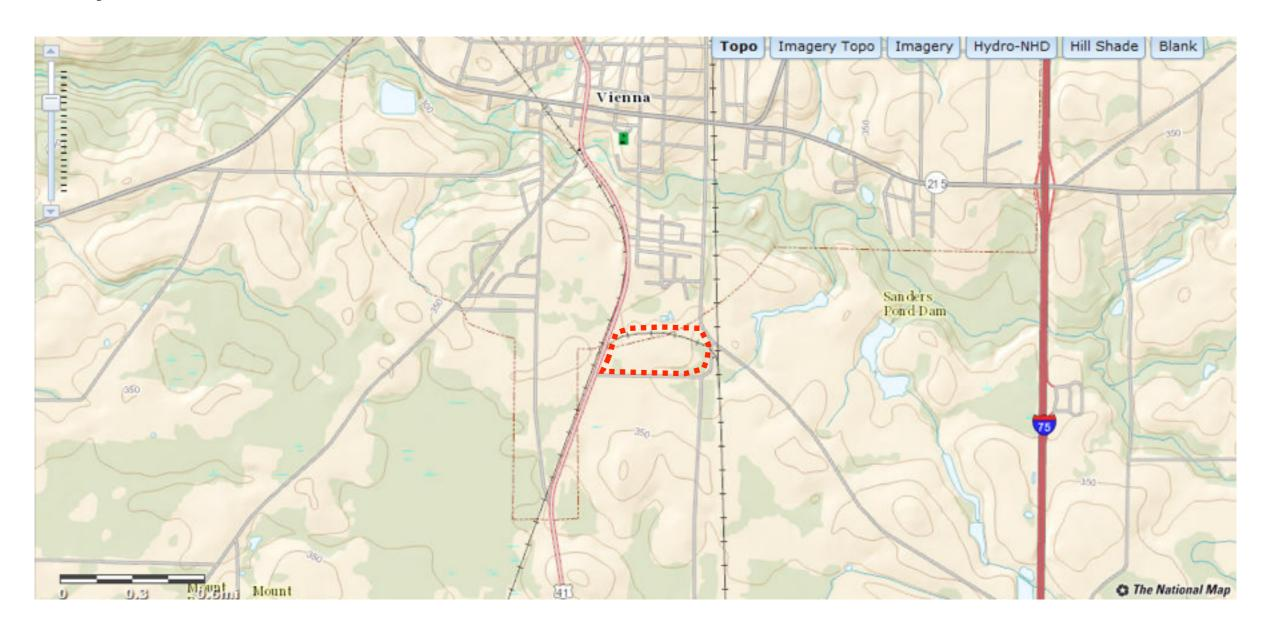
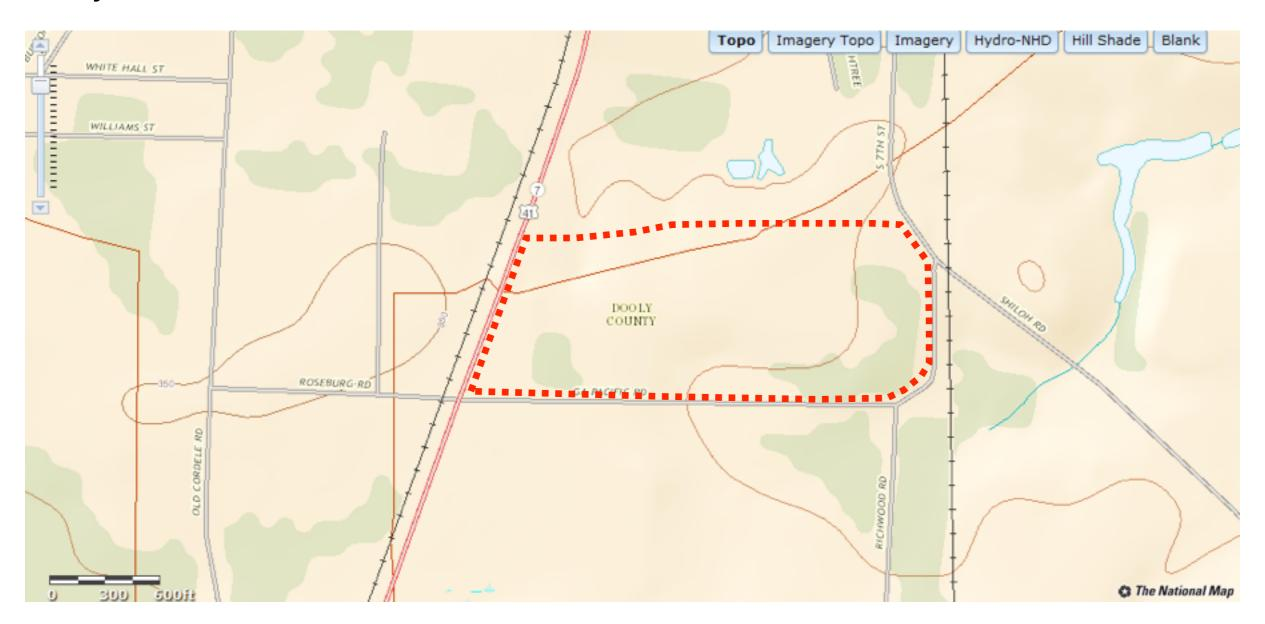
FIGURES 1abc

Project Location - Vienna, GA



ENSYN GEORGIA BIOREFINERY PROJECT 551 ROSEBURG ROAD VIENNA, GEORGIA 31092

Project Location - Vienna, GA



ENSYN GEORGIA BIOREFINERY PROJECT 551 ROSEBURG ROAD VIENNA, GEORGIA 31092

Topographic Map of Site Location

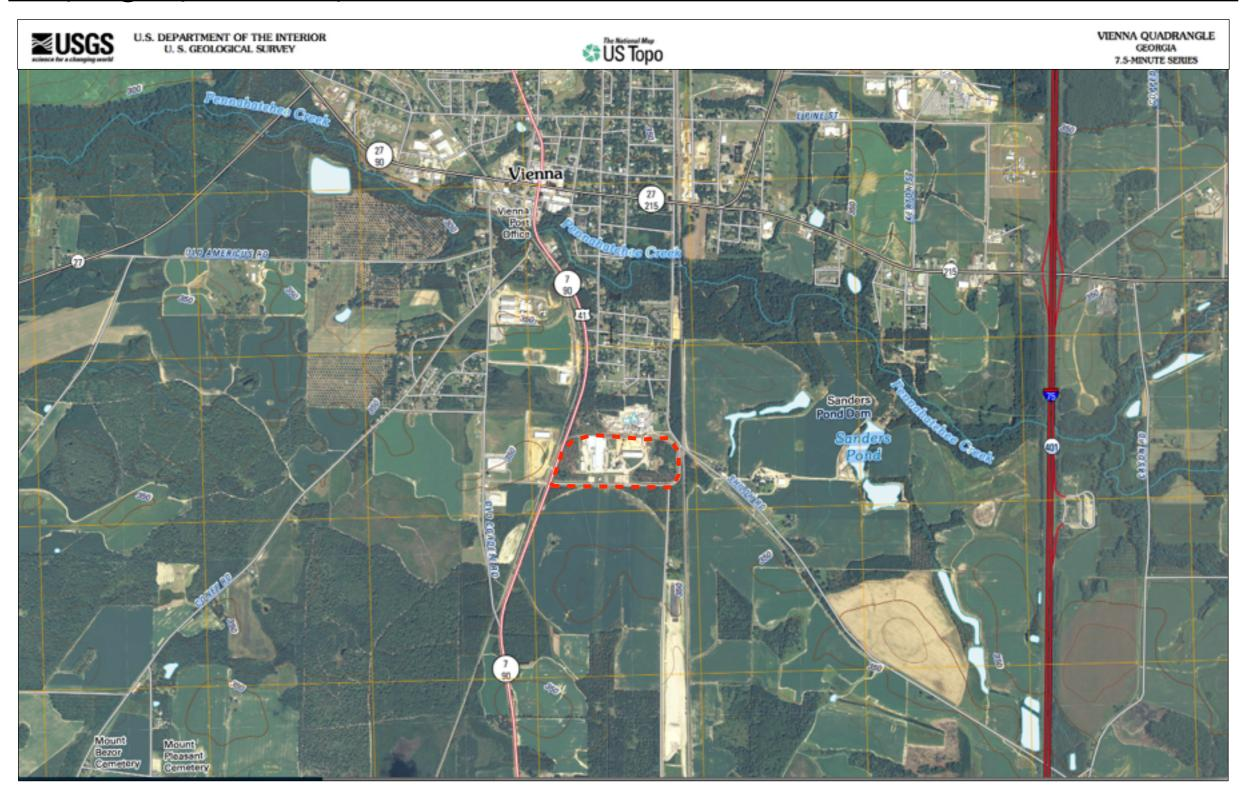


FIGURE 2

Maximum Boundary of Disturbance

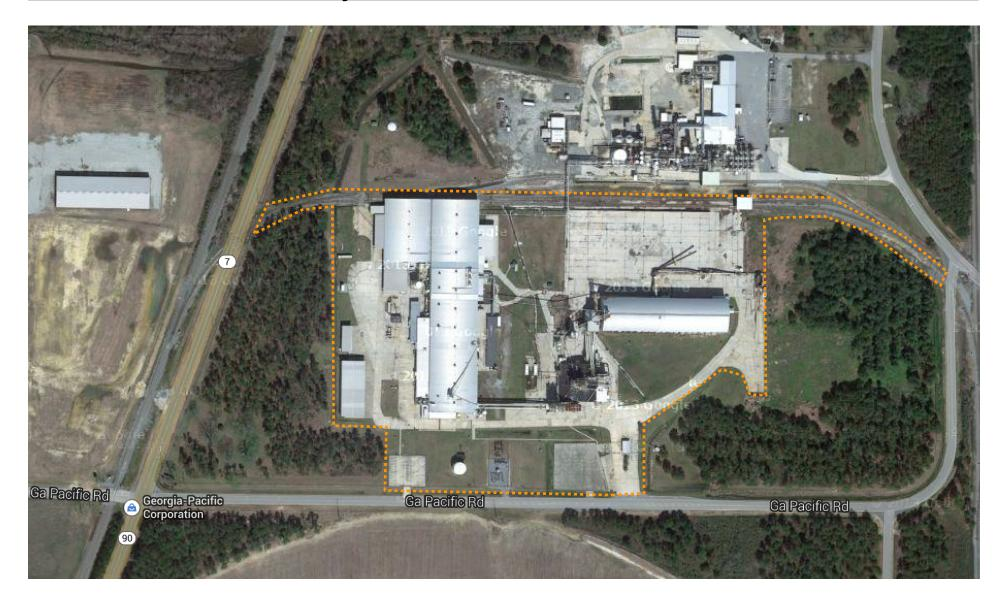




FIGURE 3

This page contains proprietary information that Ensyn requests not to be released to persons outside the Government, except for purposes for review and evaluation, under obligation of confidentiality.

The Vienna Mill - A Strategic Location

- The Vienna Mill is located 130 miles south of Atlanta along State Highway 41 on the southern Vienna, GA city limits.
- The location provides excellent rail and road access and allows flexibility in transport of RFO to market in the Gulf Coast refining region.
- The mill site was originally selected in the 1970's partially due
 to its strategic location in relation to rail transport. The Vienna
 Mill property is bounded by two major rail lines and spurs from
 both lines enter the property directly.
 - The CSX Line bounds the West side of the property. The line is one of the largest in the State and 63MM tons of of gross freight pass by the Vienna mill every year.
 - The Norfolk Southern line bounds the East side of the property. The line is mid-sized and carries 30MM tons of freight a year past the Vienna mill.

